Palynodating of subsurface sediments of bore-hole IBH-6 in Ib-River Coalfield, Orissa, India

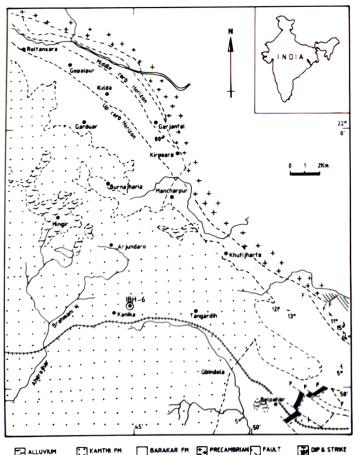
K.L. Meena

Birbal Sahni Institute of Palaeobotany, Lucknow-226 007, India

Meena K L 2000. Palynodating of subsurface sediments of bore-hole IBH-6 in Ib-River Coalfield, Orissa, India. Geophytology 29 (1&2): 111-113.

IN the general geological succession of Ib-River Coalfield, Son-Mahanadi basin the Barakar Formation overlies the Kamthi Formation (Raja Rao 1982), thus the presence of Barren Measures Formation was not demarcated and also the Raniganj Formation is not clearly defined.

The palynology of the subsurface sediments from the Belpahar area was done by Meena (1998) through a bore-hole IBSH-6 drilled near Gopalpur Village. The present core (bore-hole IBH-6) was drilled (Map-1) nearly one kilometer north of Hemagiri railway station in district Jharsuguda (Orissa).



Map 1. Showing the location of the bore-hole IBH-6 in Ib-River Coalfield.

The Belpahar area is generally marked by the cover of Kamthi Formation and the average thickness runs upto 300m. The present bore-hole was drilled at a place where Kamthi sediments are exposed within a small nala. This bore-hole runs through Raniganj, Barren Measures and Barakar Formations (Fig. 1).

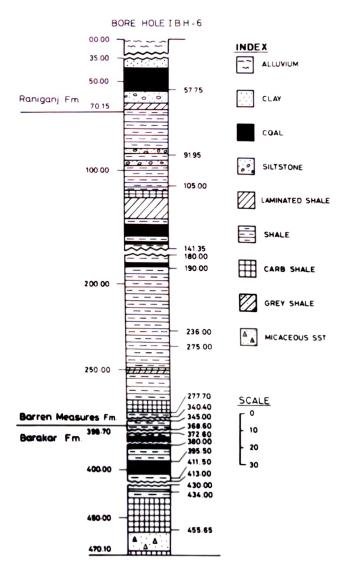
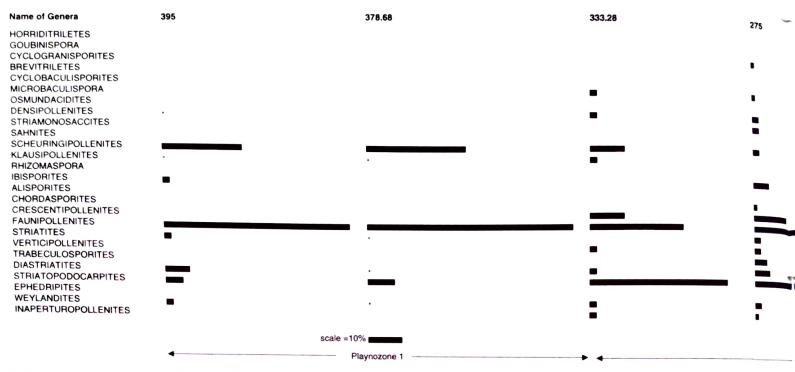


Fig. 1. Lithological succession of bore-hole IBH-6 in Ib-River Coalfield and lithological boundaries.



Histogram 1. Percentage of palynotaxa in bore-hole IBH-6 in Ib-River Coalfield.

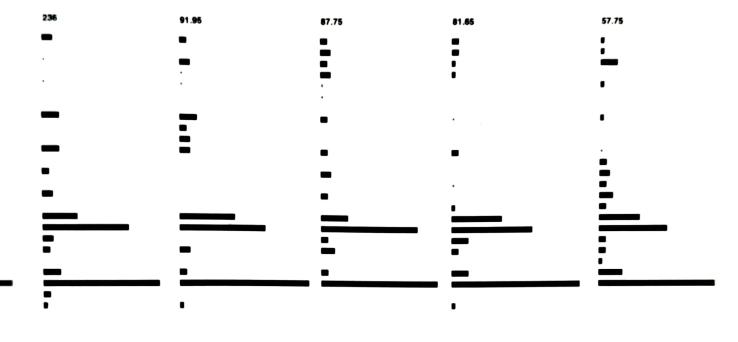
Palynological Assemblages

Out of 120 samples collected from bore-hole IBH-6, 26 samples yielded the palynomorphs (Histogram-1). The quantitative composition of the assemblages have been determined after counting 200 specimens from each sample.

A perusal of Histogram-1 reveals the presence of two assemblages: The oldest assemblage between 395.00m to 335.00m (Palynozone-1) reveals the prominence of the genera (Faunipollenites and Scheuringipollenites with significant Striatopodocarpites, Distriatites, Striatites, and Weylandites. The younger assemblage (Palynozone-2) between 332.40m to 57.75 has the dominance of Striatopodocarpites followed by Faunipollenites, Crescentipollenites and Distriatites. The presence of the Verticipollenites, Densipollenites magnicorpus and Striatites, in low precentages is significant. The appearances of Goubinispora, Trabeculosporites. Klausipollentites, Chordasporites and Falcisporites in the younger sediments also render a younger aspect to Palynozone 2.

The bore-hole IBH-6, lithologically runs through Raniganj, Barren Measures and Barakar Formations. However, the above palynological analysis suggest the presence of Faunipollenites varius Assemblage-zone (Tiwari & Tripathi 1992) representing the Upper Barakar palynozone between 395-335.00m (Palynonzone-1). The palynozone-2 is (57.75m to 332.40m) is comparable to R-IA of Damodar Basin (Tiwari & Singh 1986) representing Raniganj palynoassemblage. The upper miofloral assemblage zone demarcated by Maiti (1994) from Sundergarh District, Orissa (bore-hole IBH-16) is similar to the Palynozone-2 identified here, indicating Late Permian affinity. The present palynozone also correlates to the palynozone described from bore-hole IBSH-6 from Belpahar Area (Meena, 1998).

The prominence of *Densipollenites magnicorpus* and *Crescentipollenites fuscus* correlates the present Palynozone-2 to *Densipollenites magnicorpus* Assemblage- Zone (Tiwari & Tripathi 1992) and *Striatopodocarpites-Crescentipollenites* Zone-D of Tiwari and Tripathi (1988). The *Striatopodocarpites-Crescentipollenites* assemblage represents the topmost palynozone in the Bazargaon Area near Nagpur (Srivastava & Bhattacharyya, 1996) and underlies the Lower Kamthi palynozone (Early Triassic). In view of above the Palynozone-2 of the present investigation represents the youngest Raniganj palynozone in borehole IBH-6. Thus, the lithologically differentiated Bar-



ren Measures Formation palynologically correlates to the youngest part of Ranigani Formation. There appears to be complete absence of Barren Measures Formation in the stratigraphic succession of the borehole IBH-6 investigated here.

Playnozone 2

ACKNOWLEDGEMENT

I am grateful to the Director, Birbal Sahni Institute of Palaeobotany, Lucknow for kind permission to publish the data. I am also thankful to Mr. S. Bose, Sr. Geologist, Geological Survey of India for providing necessary facility in collection of bore core samples for present study.

REFERENCES

Fox, C.S. 1934. Lower Gondwana Coalfields of India. Mem. geol. Surv. India. 59: 1-386.

- Maiti, Amla 1994. The palynoassemblage zones of Raniganj Formation (Upper Permian) as revealed from the subsurface study in Ib-River Coalfield, Sundargarh District, Orissa, India. 9th int. Gondwana Symp. Hyderabad 1994. Abst.:
- Meena, K.L. 1998. Palynological dating of sub-surface Kamthi sediments in Ib-River Coalfield, Orissa. Geophytology 27 (1&2): 107-110.
- Raja Rao, C.S. 1982. Coal resources of Tamil Nadu, Andhra Pradesh, Orissa and Maharashtra. Bull. geol. Surv. India Ser. A. No. 45. Coalfields of India 52.
- Srivastava, Suresh C. & Bhattacharyya, A.P. 1996. Permian-Triassic palynofloral succession in subsurface from Bazargaon. Nagpur district, Maharashtra. Palaeobotanist 43 (2): 10-15.
- Tiwari, R.S. & Singh, Vijaya 1986. Palynological evidence for Permo-Triassic boundary in Raniganj Coalfield, Damodar Basin, India. Bull. geol. Min. metall Soc. India. 54: 256-264.
- Tiwari, R S. & Tripathi, A. 1980. Palynological zones and their climatic inference in the coal-bearing Gondwana of peninsular India. Palaeobotanist 36: 87-101.

(Received 19.01.1998; Accepted 08.10.1999)